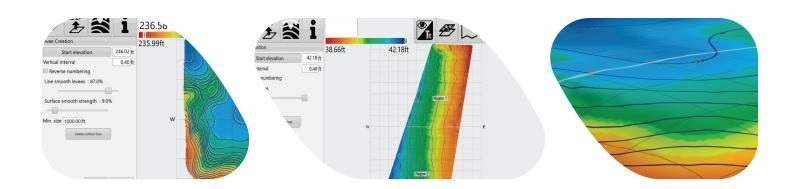


#### T3RRA Levee

T3RRA Levees tool can be used to create a single levee or a series of levees at specific elevations. Designs can be made on either the original elevation surface or a design surface.



## Levees made easy



# T3RRA Levee has all you need for designing and building your levees



Region creation



#### **Better compatibility**

Works with many data formats and 3rd party systems

Fully integrated with John Deere iGrade and John Deere collected data

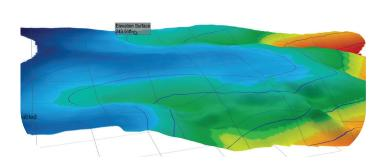
No data lock-in





#### **Better features**

Easy to use wizard operation 2D and 3D data views Animated rainfall simulation Advanced survey features





#### **Benefits**



Savings in fuel, equipment, labor and time.

Improved drainage efficiency and irrigation opportunities.

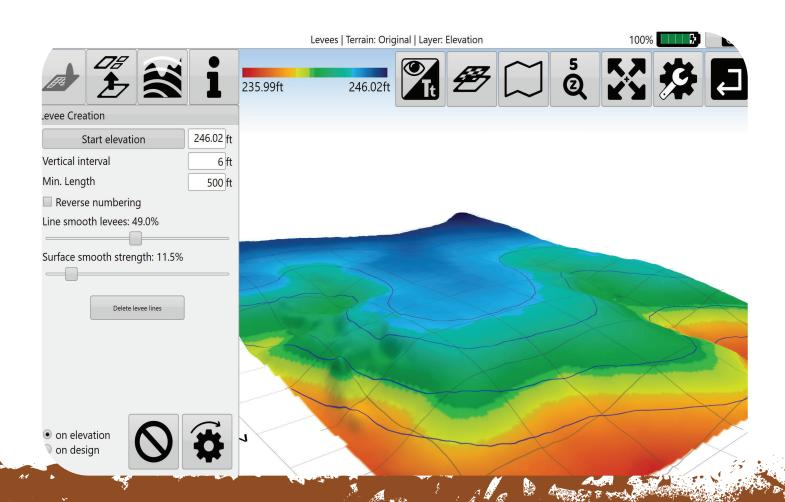
All surveyed data is compatible with other T3RRA products.

Export guidance lines for automatic steering (John Deere AutoTrac  $^{\text{\tiny{TM}}}$  required)

## Support



T3RRA levee is supported by the best service and support organization in agriculture - the John Deere dealer network.



#### **About T3RRA**

Rooted in agriculture, we are an innovative agile company that develops easy-to-use, powerful software that just works. Founded by 5 partners who have 125 years of agtech experience between them, we are dedicated to meeting the needs of farmers across the globe.

Contact your local John Deere dealer





# T3RRA





t3rra.com



info@t3rra.com



Unit 4, 18 Rocla Ct, Toowoomba 4350



twitter.com/pts\_ag

# Follow & Contact



facebook.com/precisionterrain



linkedin.com/company/precision-terrain-solutions/



youtube.com/t3rra



instagram.com/t3rracutta/